



#### **CRITERIA -IV**

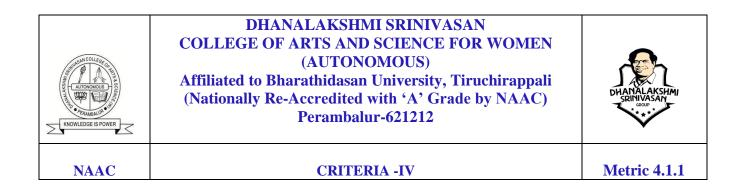
Metric 4.1.1

4.1.1 Infrastructure

## 4.1.1 Classroom

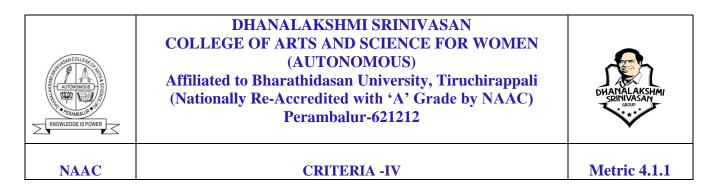















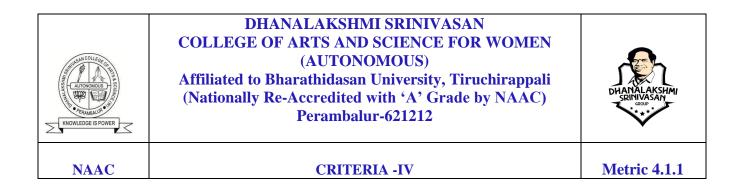






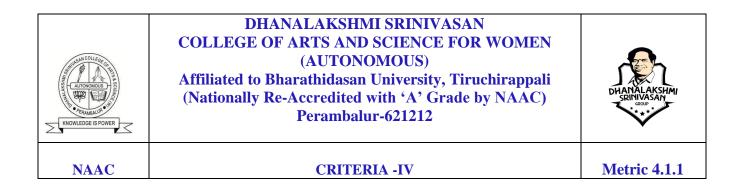







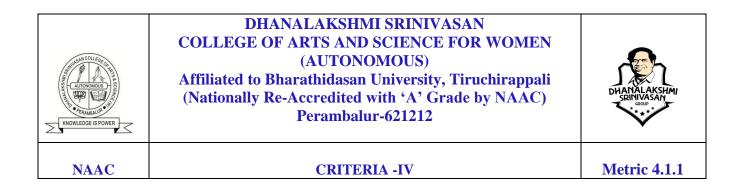


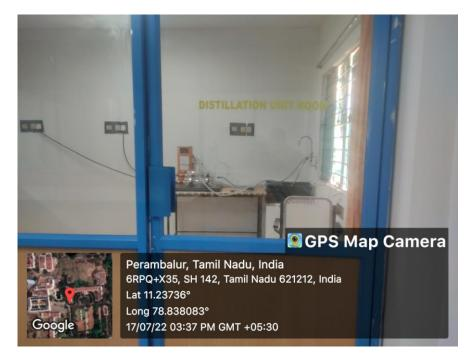







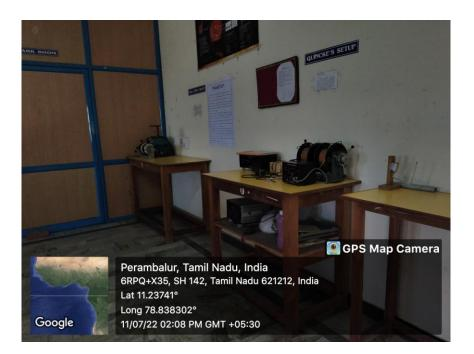





















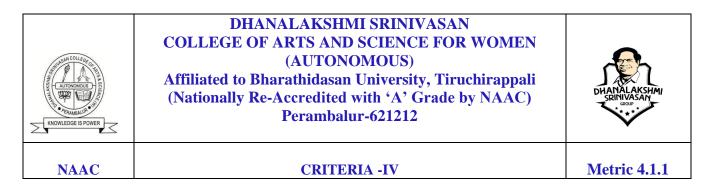
### **CRITERIA -IV**

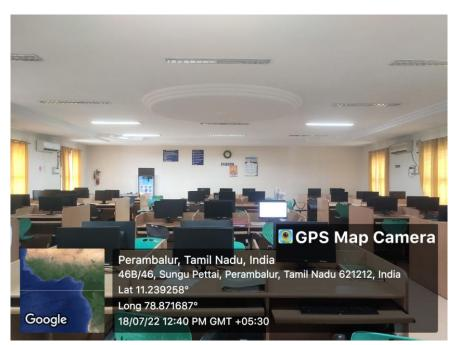
Metric 4.1.1

## 4.1.1 computer labs

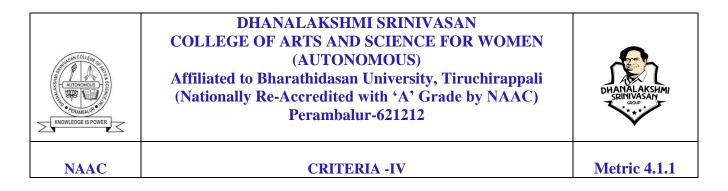






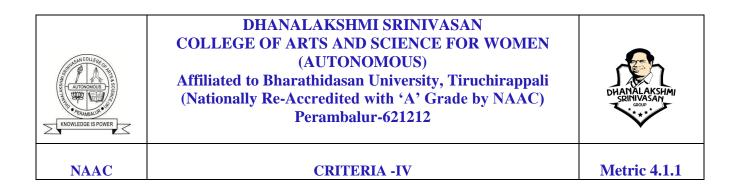






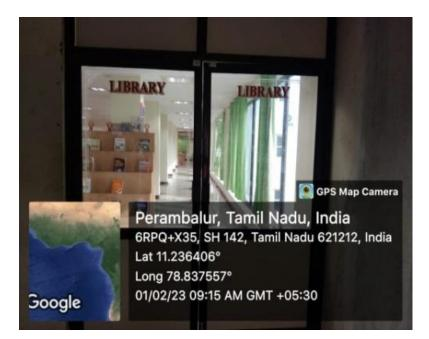


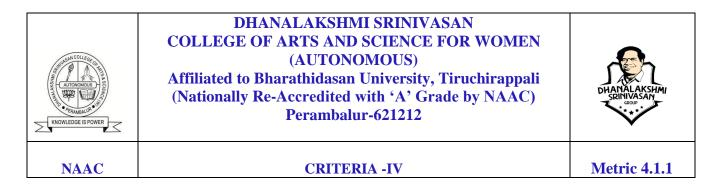




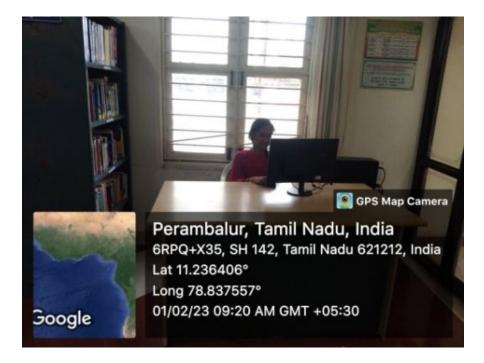
## 4.1.1 Library













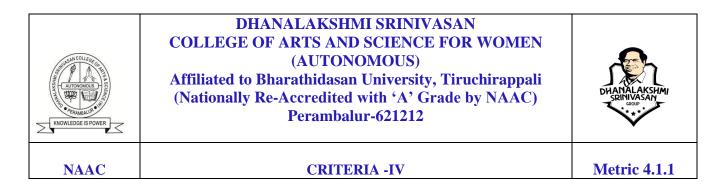
Lat 11.236615° Long 78.837536°

oogle

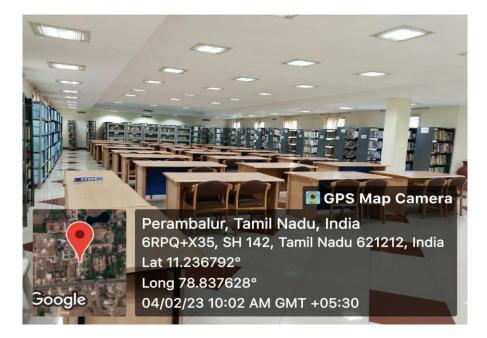


04/02/23 09:57 AM GMT +05:30

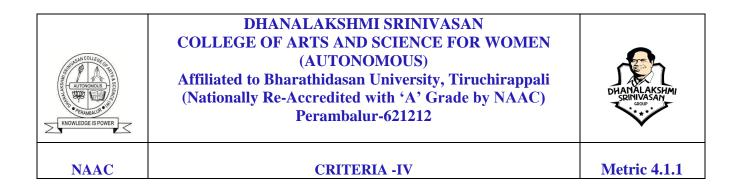
NEW ARRAIVELS







Study hall

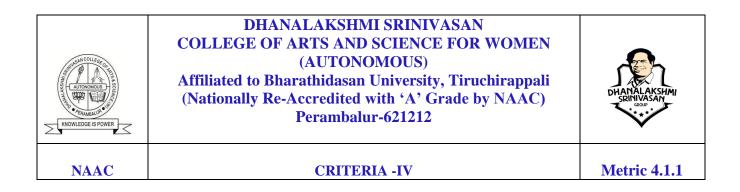


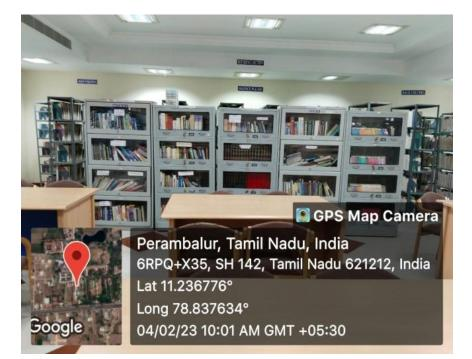


Study hall





Reference section



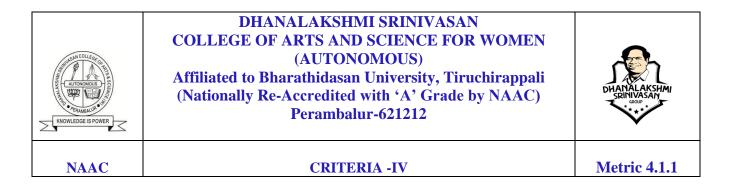





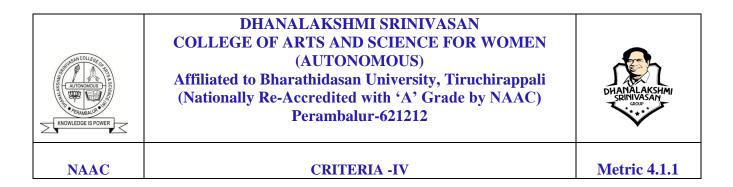






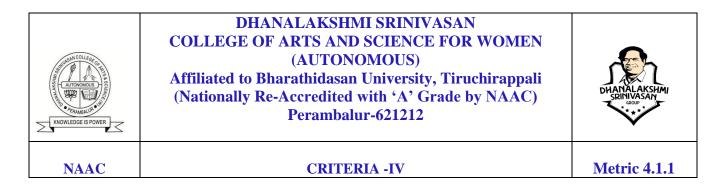


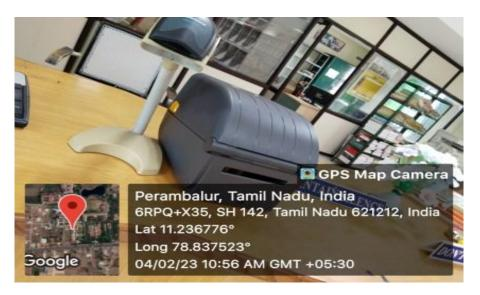








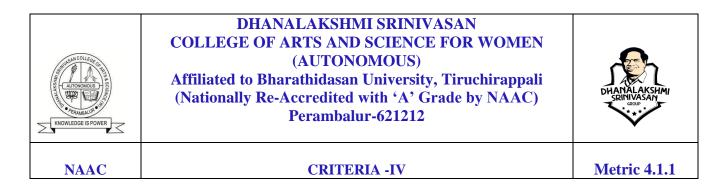




BAR CODE SCANNER


4.1.1 Admin office














#### **CRITERIA -IV**

Metric 4.1.1

## 4.1.1 **COE**









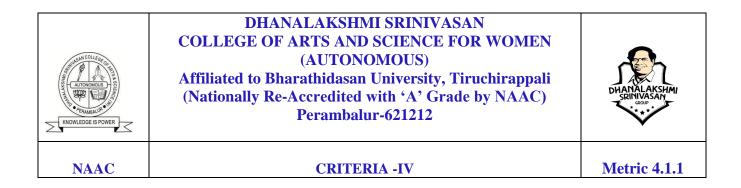
#### **CRITERIA -IV**

Metric 4.1.1


## 4.1.1 BORAD ROOM









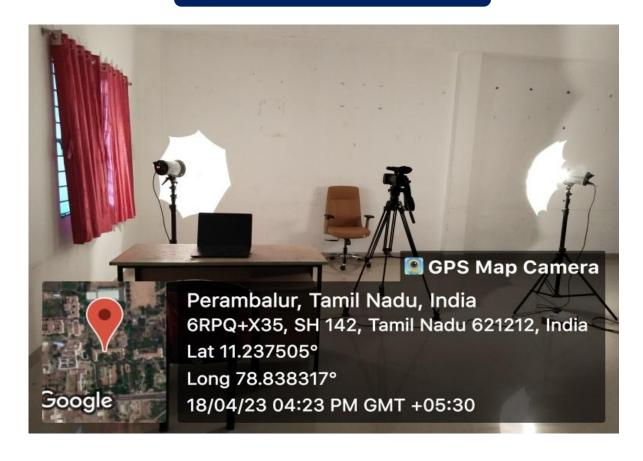


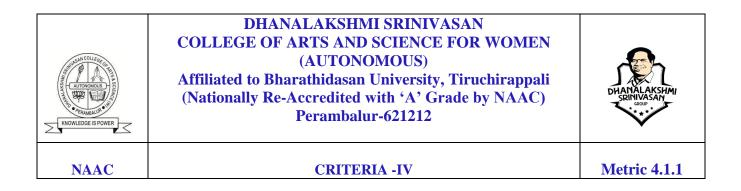


#### **CRITERIA** -IV

Metric 4.1.1


## 4.1.1 AUDIO VISUAL STUDIO ( AVS)





# 4.1.1 IQAC







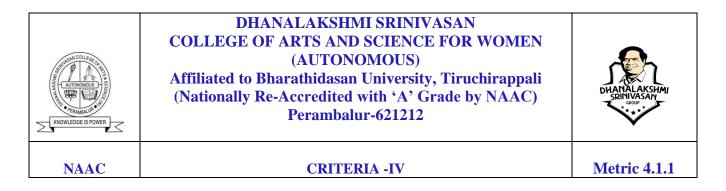
#### **CRITERIA -IV**

Metric 4.1.1

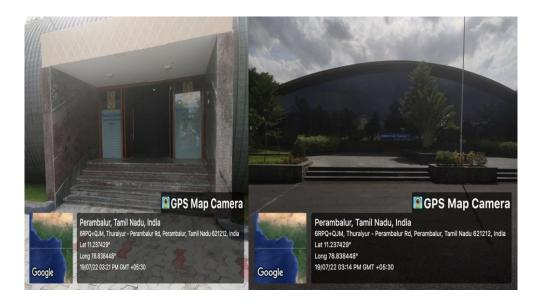
# 4.1.1 AUDITORIUM AND SEMINAR HALL














NAAC

#### DHANALAKSHMI SRINIVASAN COLLEGE OF ARTS AND SCIENCE FOR WOMEN (AUTONOMOUS) Affiliated to Bharathidasan University, Tiruchirappali (Nationally Re-Accredited with 'A' Grade by NAAC) Perambalur-621212



#### **CRITERIA -IV**

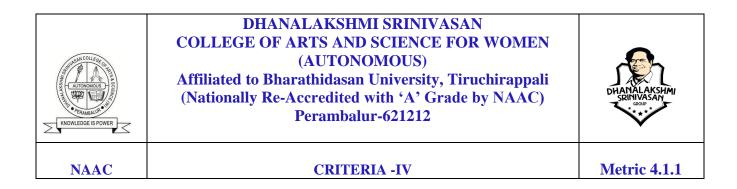
Metric 4.1.1

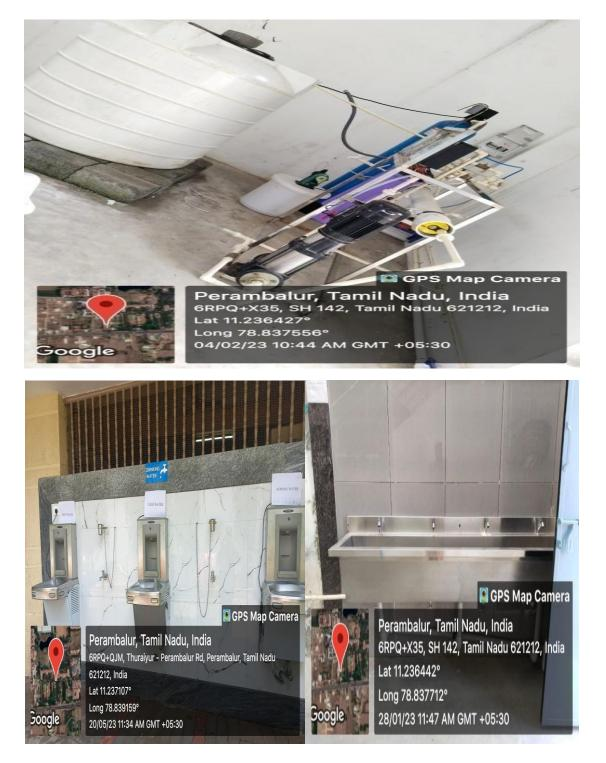
4.1.1 Amenities

#### **DISTILLATION UNIT**











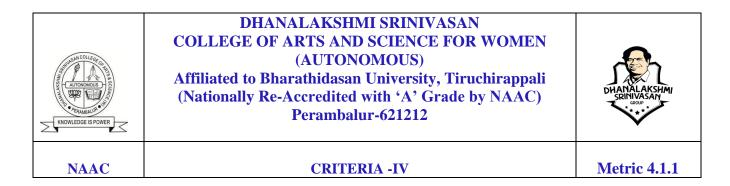
NAAC

CRITERIA -IVMetric 4.1.1FERTILIZED WATER FOR PLANT BY DRIP IRRIGATION




WASTE WATER COLLECTION POINT






#### UPS ROOM



GENERATOR-POWER SUPPLY

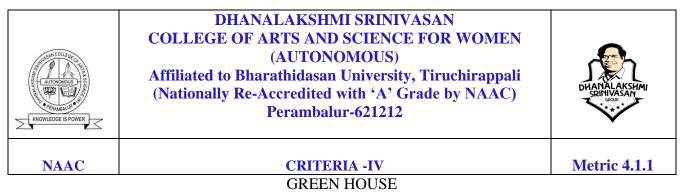








#### SICK ROOM











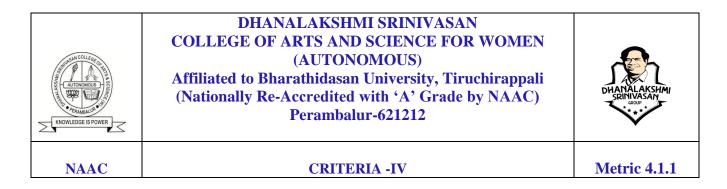


Metric 4.1.1

## CRITERIA -IV HERBAL GARDEN



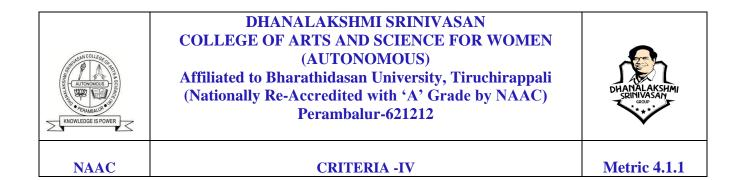




#### ATM

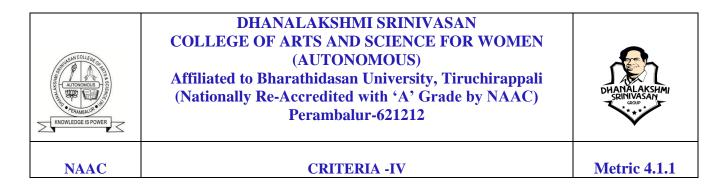







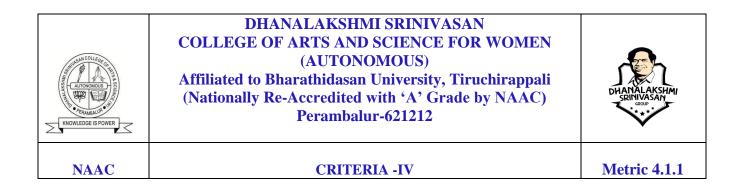
### ELEVATER





RAMP






## Canteen



### **College Entrance**








## **CRITERIA -IV**

Metric 4.1.1

## Pathway way to Admin Block



CPS Map Camera Perambalur, Tamil Nadu, India 6RPQ+QJM, Thuraiyur - Perambalur Rd, Perambalur, Tamil Nadu 621212, India Lat 11.237263° Long 78.838728\* 28/01/23 11:42 AM GMT +05:30





**Metric 4.1.1** 

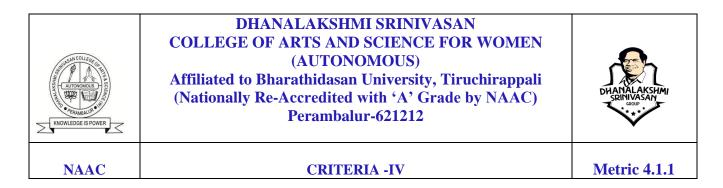
**CRITERIA -IV** 

**B-Block Pathway** 



D BLOCK






## Admin block



## **C BLOCK**

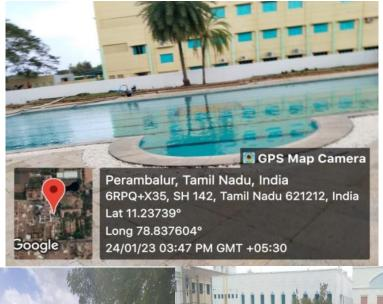




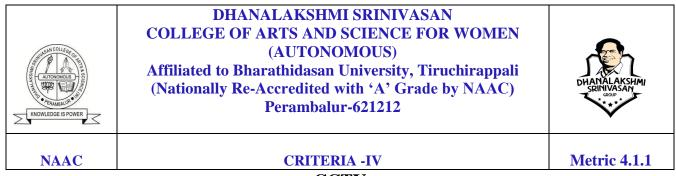


Metric 4.1.1

**CRITERIA -IV** Swimming Pool





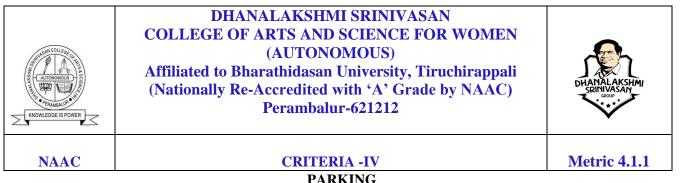


CCTV



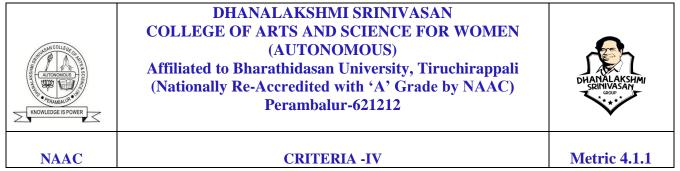
**Security Office** 






# PARKING



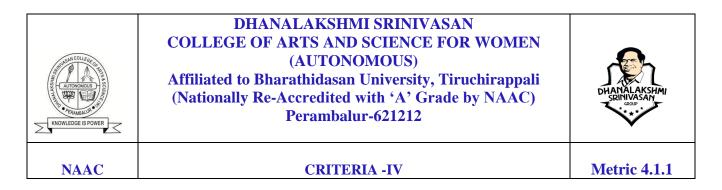


# **Transport facility**



Battery car







## TEMPLE



